



Raw Water Main

---- Water Main

Bore

Reservoir

Reservoir (Dam)

Water Treatment Plant

FUTURE TRUNK INFRASTRUCTURE

---- Raw Water Main

- Water Main

Bore

Pump Station

Reservoir

Reservoir (Dam)

Water Treatment Plant

General

Property Boundaries

Service Catchment Boundary

Waterway

Local Government Boundary

DIGITAL CADASTRAL DATA BASE - BOUNDARY & TERRAIN INFORMATION.

Based on or contains data provided by the State of Queensland (Department of Natural Resources and Mines) [2017 to 2019]. In consideration of the State permitting use of this data you acknowledge and agree that the State gives no warrantly in relation to the data (including accuracy, reliability, completeness, currency or suitability) and accepts no liability (including without limitation, liability in negligence) for any loss, damage or costs (including consequential damage) relating to any use of the data. Data must not be used for direct marketing or be used in breach of the privacy laws.

Geocentric Datum of Australia (GDA94)

Version: 1.0

Gazettal Date: 01/04/2021

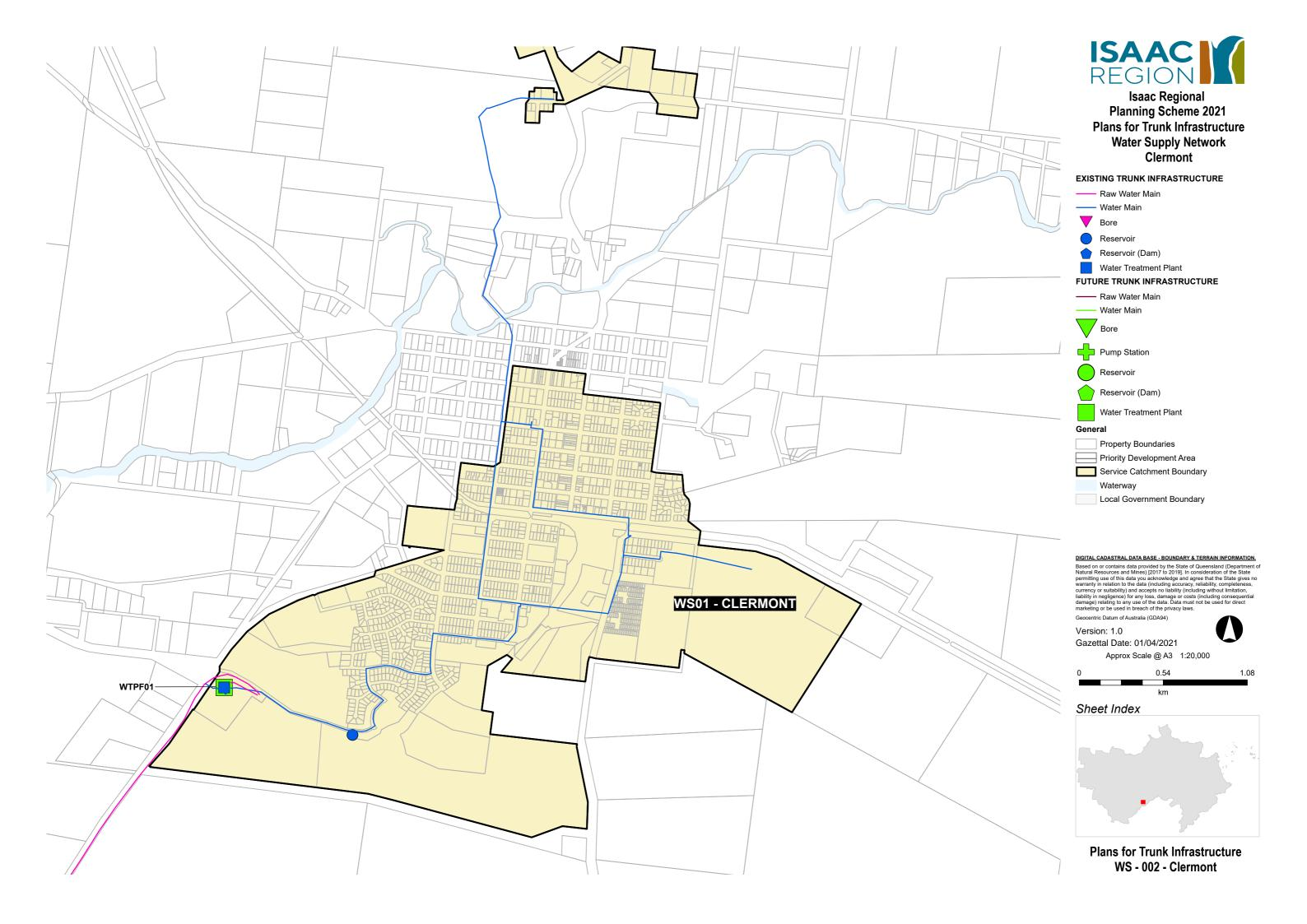
Approx Scale @ A3 1:1,500,000

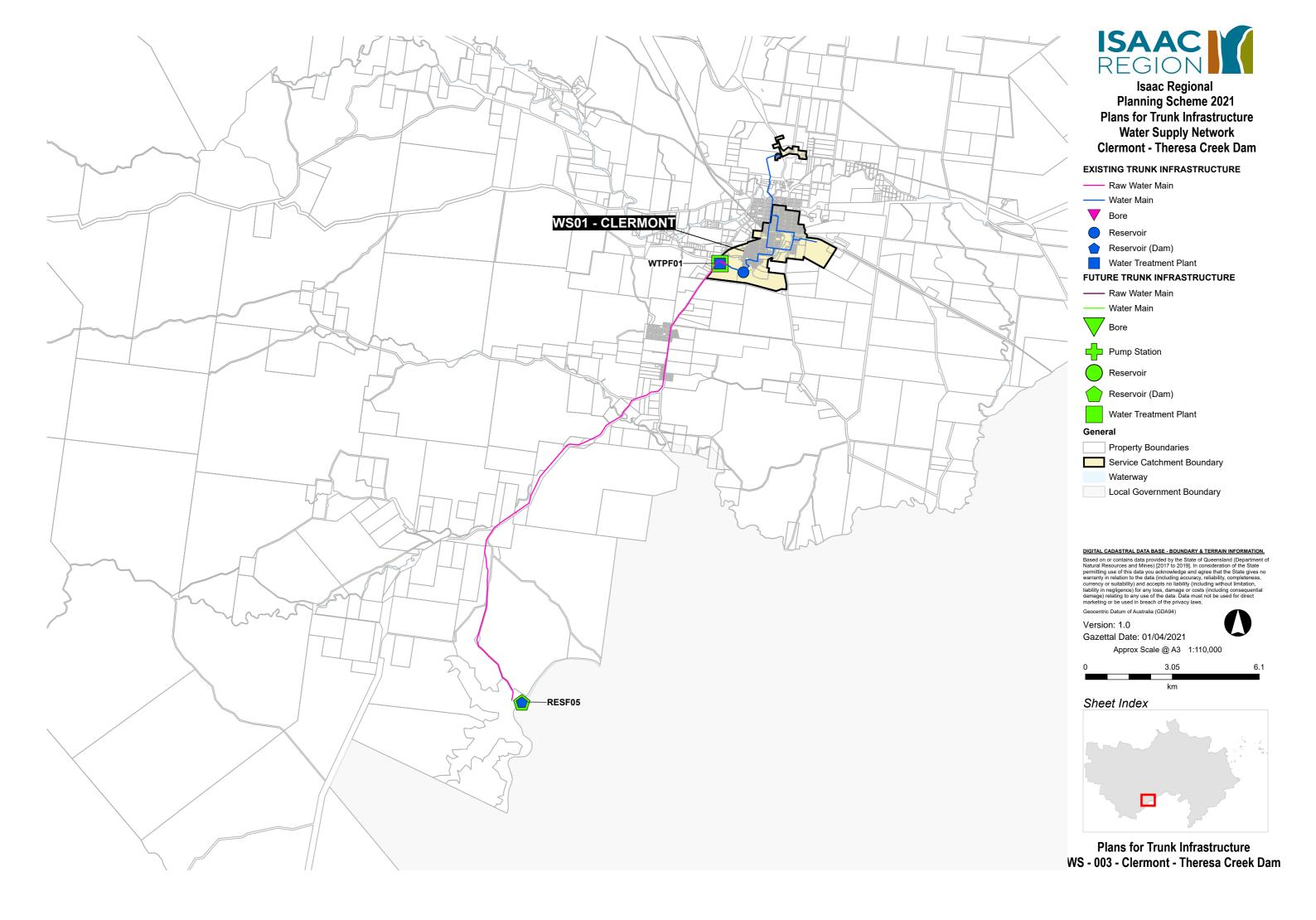


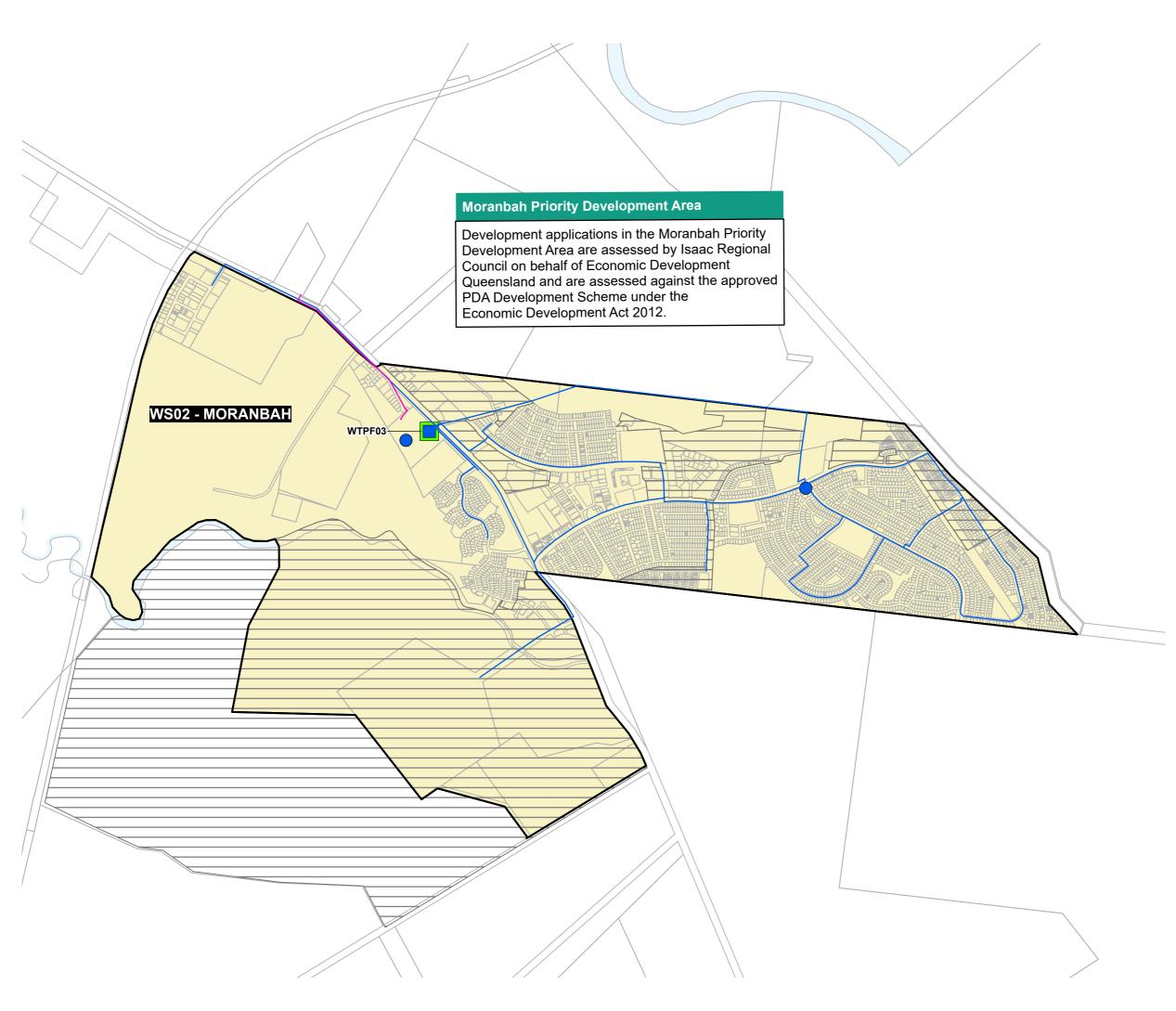
Sheet Index



Plans for Trunk Infrastructure WS - 001 - Isaac Region









Isaac Regional
Planning Scheme 2021
Plans for Trunk Infrastructure
Water Supply Network
Moranbah

EXISTING TRUNK INFRASTRUCTURE

---- Raw Water Main

---- Water Main

Bore

Reservoir

Reservoir (Dam)

Water Treatment Plant

FUTURE TRUNK INFRASTRUCTURE

Raw Water Main

Water Main

Bore

Pump Station

Res

Reservoir

Reservoir (Dam)

Water Treatment Plant

General

Property Boundaries

Priority Development Area

Service Catchment Boundary
Waterway

Local Government Boundary

DIGITAL CADASTRAL DATA BASE - BOUNDARY & TERRAIN INFORMATION.


Based on or contains data provided by the State of Queensland (Department of Natural Resources and Mines) [2017 to 2019]. In consideration of the State permitting use of this data you acknowledge and agree that the State gives no warranty in relation to the data (including accuracy, reliability, completeness, currency or suitability) and accepts no liability (including without limitation, liability in negligence) for any loss, damage or costs (including consequential damage) relating to any use of the data. Data must not be used for direct marketing or be used in breach of the privacy laws.

Geocentric Datum of Australia (GDA94)

Version: 1.0

Gazettal Date: 01/04/2021

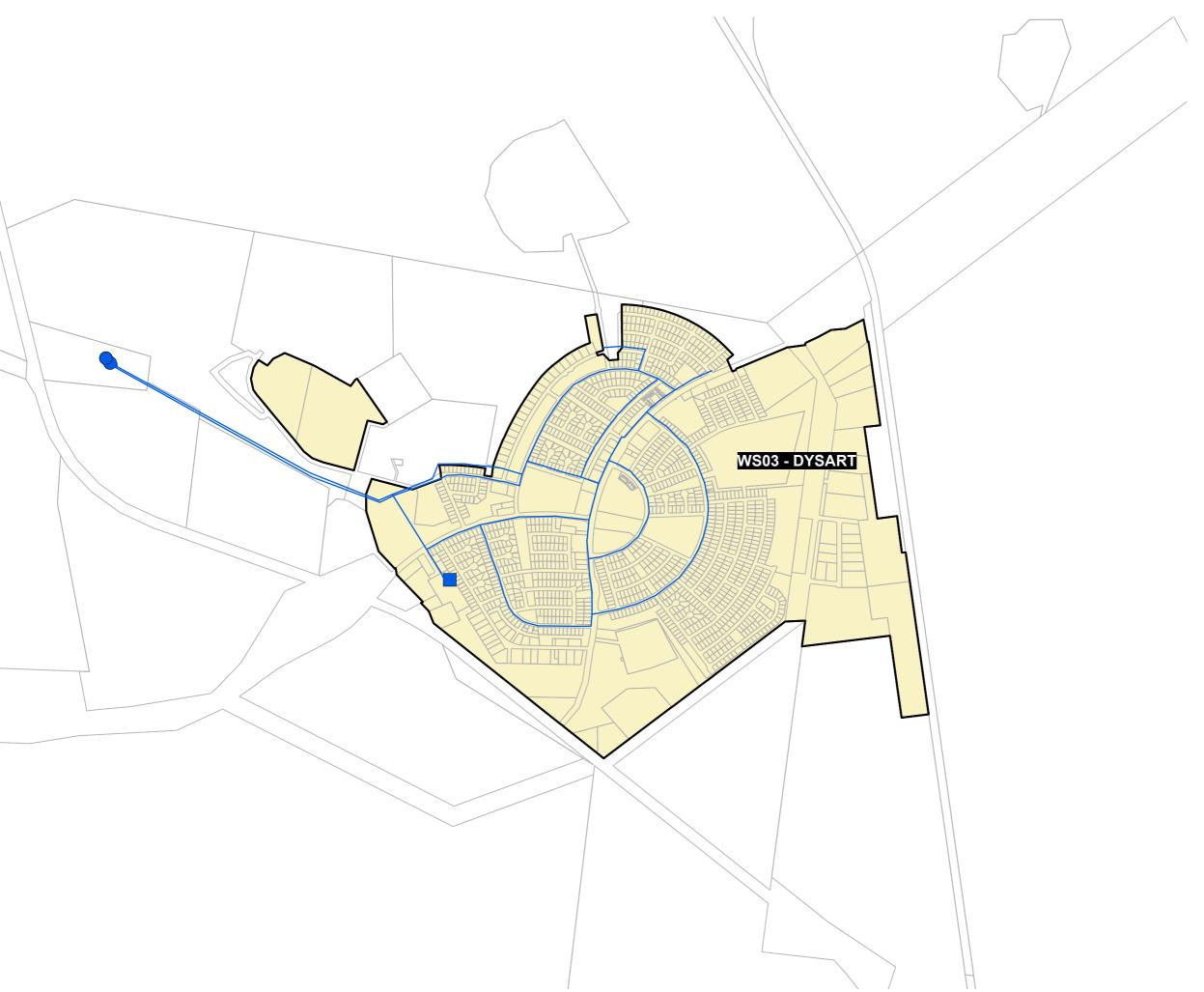
Approx Scale @ A3 1:30,000



Sheet Index



Plans for Trunk Infrastructure WS - 004 - Moranbah





Isaac Regional Planning Scheme 2021 Plans for Trunk Infrastructure Water Supply Network Dysart

EXISTING TRUNK INFRASTRUCTURE

---- Raw Water Main

---- Water Main

Bore

Reservoir

Reservoir (Dam)

Water Treatment Plant

FUTURE TRUNK INFRASTRUCTURE

- Raw Water Main

— Water Main

Bore

Pump Station

•

Reservoir

Reservoir (Dam)

Water Treatment Plant

General

Property Boundaries

Priority Development Area

Service Catchment Boundary

Waterway

Local Government Boundary

DIGITAL CADASTRAL DATA BASE - BOUNDARY & TERRAIN INFORMATION.

Based on or contains data provided by the State of Queensland (Department of Natural Resources and Mines) [2017 to 2019]. In consideration of the State permitting use of this data you acknowledge and agree that the State gives no warranty in relation to the data (including accuracy, reliability, completeness, currency or suitability) and accepts no liability (including without limitation, liability in negligence) for any loss, damage or costs (including consequential damage) relating to any use of the data. Data must not be used for direct marketing or be used in breach of the privacy laws.

Geocentric Datum of Australia (GDA94)

Version: 1.0

Gazettal Date: 01/04/2021

0 0.54 1.08

Approx Scale @ A3 1:20,000

Sheet Index

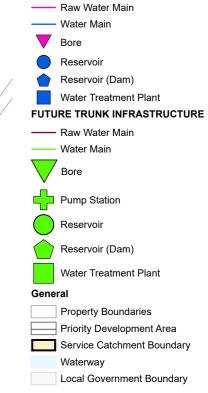


Plans for Trunk Infrastructure WS - 005 - Dysart



Isaac Regional Planning Scheme 2021 Plans for Trunk Infrastructure Water Supply Network Middlemount

EXISTING TRUNK INFRASTRUCTURE



DIGITAL CADASTRAL DATA BASE - BOUNDARY & TERRAIN INFORMATION.

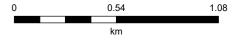
Based on or contains data provided by the State of Queensland (Department of Natural Resources and Mines) [2017 to 2019]. In consideration of the State permitting use of this data you acknowledge and agree that the State gives no warranty in relation to the data (including accuracy, reliability, completeness, currency or suitability) and accepts no liability (including without limitation, liability in negligence) for any loss, damage or costs (including consequential damage) relating to any use of the data. Data must not be used for direct marketing or be used in breach of the privacy laws.

Geocentric Datum of Australia (GDA94)

Version: 1.0

Gazettal Date: 01/04/2021

Approx Scale @ A3 1:20,000 0.54



Sheet Index



Plans for Trunk Infrastructure WS - 006 - Middlemount

